Three Dimensional Location Tracking in Container Shipment Area Using WSN

C.Vinothkumar¹, C.Senthilkumar², A.Alagu Thanga Durai³

¹Assistant Professor, Department of Electronics and Communication Engineering, Mahakavi Bharathiyar College of Engineeering and Technology, Vasudevanallur, Tamil Nadu, India

²Assistant Professor , Department of Electronics and Communication Engineering, Mahakavi Bharathiyar College of Engineeering and Technology, Vasudevanallur, Tamil Nadu, India

³B. E, Department of Mechanical Engineering, Mahakavi Bharathiyar college of Engineeering and Technology , Vasudevanallur , Tamil Nadu, India

Abstract

Wireless Sensor Network based location tracking is always a concerned area in shipping industry, construction and material location in stacks. The WSN based 3D location tracking algorithm can be used to track and analyze the possible location and it can identify the target object both in indoor and outdoor environmental area. The Received Signal Strength indication is useful for calculating the distance between transmitter and receiver. The location of the Transmitter is calculated with help of gradient descent method. This paper propose a real time WSN based 3D location tracking algorithm that can be used to gradually locate towards the exact location of the target object and enhancing management, safety for the shipping industries.

Keywords: 3D Location Tracking, Trilateration, Friendly ARM, RSSI, ZigBee, Wireless Sensor Network

1. Introduction

The Shipment industry must manage large numbers of Shipment workers, costly materials, and a variety of container equipment. To successfully manage projects, the shipment manager requires effective monitoring of container movements, container locations, and container equipment. WSN is one of the major technologies of the twentieth century,

owing to its durability, rich data capacity, repetitive read/write, and non-contact features, which has become a new technology for enhancing container management in shipment areas. In recent years, researchers have actively used WSN technology in location tracking. The developed results are applicable in assisting shipment managers in locating the positions of relevant container, equipment, apparatus and materials, enhancing management efficiency.

1.1 Wireless Sensor Network Technology

Wireless sensor network (WSN) refers to a group of spatially dispersed and dedicated sensors for monitoring and recording the physical conditions of the environment and organizing the collected data at a central location. WSNs measure environmental conditions like temperature, sound, pollution levels, humidity, wind speed and direction, pressure, etc. WSNs were initially designed to facilitate military operations but its application has since been extended to health, traffic, and many other consumers and industrial areas. WSN consists of anywhere from a few hundreds to thousands of sensor nodes. The

ISSN: 2320 – 8791 (Impact Factor: 1.479)

www.ijreat.org

sensor node equipment includes a radio transceiver along with an antenna, a microcontroller, an interfacing electronic circuit, and an energy source, usually a battery.

1.2 ZigBee Technology

ZigBee protocol provides an open standard for lowpower wireless networking of monitoring and control devices. ZigBee was created for applications that require low cost and low power, but with the need for a large degree of flexibility. ZigBee uses the IEEE 802.15.4 physical and MAC layers to provide standards-based, reliable wireless data transfer. ZigBee was created to satisfy the market's need for a cost-effective, standards-based wireless network that supports low data rates, low power consumption, ZigBee adds network security, and reliability. structure, routing, and security (e.g., key management and authentication) to complete the communications suite. ZigBee uses the license-free ISM bands, which provide unrestricted geographic use.

The new standard targets home and building control, automation, security, consumer electronics, PC peripherals, medical monitoring, and toys. These applications require a technology that offers long battery life, reliability, automatic or semiautomatic installation, the ability to easily add or remove network nodes, signals that can pass through walls and ceilings, and low system cost. ZigBee and the underlying 802.15.4 standard offer the system designer several classes of devices: the reducedfunctionality device (RFD), the full-functional device (FFD), and the network coordinator. All ZigBee networks have at least one RFD or FFD and a network coordinator. Most sensor applications fall natively into the RFD class, with extended networks making use of both FFDs and network coordinators to form bridges and links required by the network topology. ZigBee networks can form autonomously, based on connectivity and function.

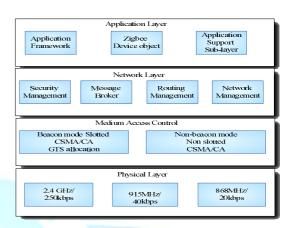


Figure 1. ZigBee Architecture

2. Location Tracking Methods

Automatic location tracking system automatically detects and tracks the location of the target. Accurate location information is important for location-based service. Increasing commercial use of the wireless sensor network technology will soon make it possible to locate anything, anywhere, anytime. The Wireless sensor technology can provide extremely accurate location information for target tracking techniques. Location technology is an emerging application field that uses the physical, geometric, and logical location information about people or objects.

The Proposed location tracking method by implementing it for a real-time Container tracking system in a noisy and complex shipment area. It reduces the Computation time and enhances the operational efficiency. This WSN 3D Location tracking algorithm can be used for tracking packages in storage environment and personal tracking in pervasive environment. Location tracking refers to the attaining of the current position of an object, stationary or moving. Wireless sensor network concepts frequently used in location tracking are trilateration and triangulation. There are two types of wireless sensor network concepts frequently used in location tracking are trilateration and triangulation.

ISSN: 2320 – 8791 (Impact Factor: 1.479)

www.ijreat.org

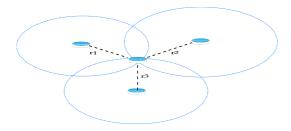


Figure 2. Trilateration Location Tracking Method

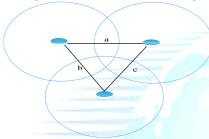


Figure 3. Triangulation Location Tracking Method

3. Proposed Work

This work develops WSN based three dimensional location tracking algorithm in real time. The distance between the sender and receiver is measured using RSSI which is given from XBee motes. Eight XBee motes are being located at the eight corners of the sensing location, Since the containers are cuboidal in nature the location sensing area is also taken as cuboidal in type. Each container in the sensing algorithm is allocated different frequencies for communication purposes.

The target container is communicated with the allocated frequencies with the eight sensor nodes and the RSSI value of the eight sensor nodes is being calculated and used in the following algorithm. When the RSSI value of the XBee motes are low or zero, the target is not located in that specified area. The RSSI Value of Three antennas are taken for computing the location of the target. The RSSI output is always analog and is given to GPIO port of ARM 9, it acts as an ADC. Finally we get Result in Digital Form. Based on the RSSI value we find the distance between Transmitter and Receiver. If RSSI Value is high, distance between Transmitter and Receiver is

low. Same as RSSI value is low, distance between Transmitter and Receiver is high.

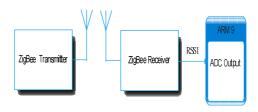


Figure 4. Block Diagram for RSSI Measurement



Figure 5. Real time RSSI Measurement

3.1 Three-Dimensional (3D) Location Tracking Algorithms

Trilateration location concept coupled with WSN technology is used to design a 3D location tracking methodology. Compare with existing algorithm it satisfies following thing, it includes no need for no of reference object, and also manage the power management.

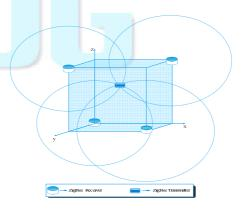


Figure 6. Three Dimensional Wireless Sensor Network

www.ijreat.org



Figure 7. Real time WSN Based Three Dimensional Location
Tracking

3.2 Location Tracking Algorithm Procedure

Received Signal Strength Indication (RSSI) is a measurement of the power present in a received radio signal. The received signal strength is a function of the transmitted power and the distance between the sender and the receiver. The received signal strength will decrease with increased distance as the equation below shows.

$$RSSI = -(10 \text{ n } \log_{10}(d) + A) -----(1)$$

- n: signal propagation constant, also named propagation exponent.
- · d: distance from sender.
- A: received signal strength at a distance of one meter.

Wireless Signal Attenuation Curve is used to calculate the distance between the ZigBee Transmitter and ZigBee Receiver. The distance between Transmitter and Receiver is measured by employing the wireless signal attenuation with distance principle. RSSI is a signal or circuit that indicates the strength of the incoming (received) signal in a receiver.

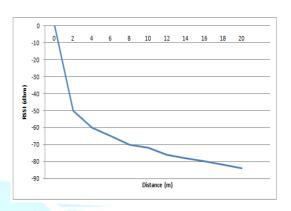


Figure 8. RSSI versus Distances

3.3. Algorithm for distance Calculation

Input: Initialize Location

 $(x_k, y_k, z_k) \leftarrow$ Co-ordinate of ZigBee Receiver.

 $(x_i, y_i, z_i) \leftarrow$ Initial Co-ordinate of ZigBee Transmitter.

Output: Target Location

 $(x_t, y_t, z_t) \leftarrow Actual location of ZigBee transmitter$

Begin Process

Calculate Distance of ZigBee Transmitter.

$$\bar{\mathbf{z}}_{ik} = \sqrt{(\mathbf{x}_i - \mathbf{x}_k)^2 + (\mathbf{y}_i - \mathbf{y}_k)^2 + (\mathbf{z}_i - \mathbf{z}_k)^2}$$

$$S_{ik} = RSSI = -(10nlog_{10}(d) + A)$$

Calculate the Error In Between ZigBee Receiver and ZigBee Transmitter.

$$e_{ik} = (S_{ik} - \mathbf{s}_{ik})$$

If (eik< 0.1)

Plot the ZigBee Transmitter Location Co-ordinate in 3D.

Else

Loop Repeated Until finding the Location of ZigBee Transmitter.

$$x(i+1)=x_i+\Delta x_i$$
, $y(i+1)=y_i+\Delta y_i$, $z(i+1)=z_i+\Delta z_i$

$$\Delta x_i = \alpha_x \ x_i \delta_{ik}$$
 , $\Delta y_i = \alpha_y \ y_i \delta_{ik}$, $\Delta z_i = \alpha_z \ z_i \delta_{ik}$

 $\delta_{ik} = E_{ik} \times e_{ik}$

End process

 $e_{ik} \leftarrow$ Distance Error Between ZigBee Transmitter and ZigBee Receiver.

 $S_{ik} \leftarrow$ Distance Between the ZigBee Transmitter i and ZigBee Receiver k.

₹_{ik}← Straight Line Distance Between ZigBee Receiver and ZigBee Transmitter.

5ik ← Gradient.

 $\alpha_x = \alpha_y = \alpha_z = 5 \times 10^{-5}$ \leftarrow Adjustment Rates.

4. Algorithm Verification

To verify the performance of the proposed WSN based efficient 3D location tracking for Container Shipment, an actual case was carried out in a location space (10m in length, 4m in width, and 8m in height). The actual target object coordinate is (6m, 3m, 5m). In the central initial point case, the convergence courses along the x, y, z-axis are simultaneously adjusted and approach the actual coordinate. Fig. 9 displays the convergence trend, and Fig. 10 displays the spatial location tracking for target Object.

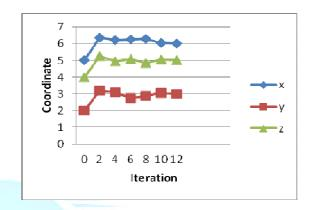


Figure 9. Convergence trend (center initialization)

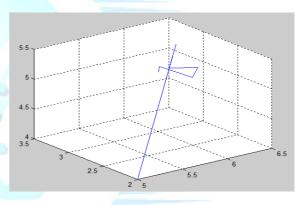


Figure 10. Location tracking (center initialization)

5. Conclusions

This paper employed the trilateration concept to develop a WSN based location tracking algorithm Using gradient descent method for shipping areas and other outdoor target locating applications. The performance of the proposed algorithm was verified using a real Case. The proposed algorithm proves itself to be robust and accurate in location tracking of the target node with a less number of convergences. The target node is located within less computation and within less duration.

References

[1] Jongchul Song, Carl T. Haas, Carlos H. Caldas, Tracking the Location of Materials on Construction Job Sites, Journal of Construction Engineering and Management, (2006) vol 132, 911. ISSN: 2320 – 8791 (Impact Factor: 1.479)

www.ijreat.org

- [2] Jennifer Yick, Biswanath Mukherjee, Dipak Ghosal, Wireless sensor network survey, Elsevier, Computer Networks 52 (2008) 2292–2330.
- [3] W.S. Jang, W.M. Healy, Wireless sensor network performance metrics for building applications, Energy and Buildings, (2010) vol 42, 862–868.
- [4] Gungor V.C, Hancke G.P, Industrial Wireless Sensor Networks: Challenges, Design Principles, and Technical Approaches, IEEE Transactions on Industrial Electronics, (2009) Vol 56, 4258 – 4265.
- [5] Cenedese.A, Ortolan.G, Bertinato.M, Low-Density Wireless Sensor Networks for Localization and Tracking in Critical Environments, IEEE Transactions on Vehicular Technology, (2010) Vol 59, 2951 – 2962.
- [6] Raul Moraisa, Miguel A. Fernandes, Samuel G. Matos, Carlos Ser odioa, P.J.S.G. Ferreir, M.J.C.S. Reis, A ZigBee multi-powered wireless acquisition device for remote sensing applications in precision viticulture, Elsevier, computers and electronics in agriculture, (2008) vol 62, 94–106.
- [7] Y W Zhu, XX Zhong , J F Shi, The Design of Wireless Sensor Network System Based on ZigBee Technology for Greenhouse , Journals of Physics (2006) vol 48.
- [8] Yun Feng Ni, Jian Liu, Based on ZigBee Technology Remote Health Care System Design and Research, Journals of Advanced Materials Research (2012), Vol 433 – 440, 3439-3444.
- [9] Ignacio Recio, José M. Moya, Álvaro Araujo, Juan Carlos Vallejo and Pedro Malagón, Analysis and Design of an Object Tracking Service for Intelligent Environments, SpringerLink (2009) Volume 5518, 914-921.
- [10] Shumei Zhang, Paul J. McCullagh, Chris Nugent, Huiru Zheng, Norman Black, Reliability of Location Detection in Intelligent Environments, SpringerLink, Advances in Intelligent and Soft Computing (2011), Vol 92, 181-188.
- [11] Jing Wang, R. K. Ghosh ,Sajal K. Das ,A survey on sensor localization ,SpringerLink, Control Theory and Applications (2010) Vol 8, 2-11.
- [12] D.E. Manolakis, Efficient solution and performance analysis of 3-d position estimation by trilateration, IEEE Transactions on Aerospace and Electronic Systems (1996) vol 4, 1239–1248.
- [13] F. Thomas, L. Ros, Revisiting trilateration for robot localization, IEEE Transactions on Robotics, (2005) vol 1, 93–102.
- [14] W. Gueaieb, M.S. Miah, An intelligent mobile robot navigation technique using RFID technology, IEEE

- Transactions on Instrumentation and Measurement 57 (9) (2008) 1908–1917.
- [15] Chien-Ho Ko, RFID 3D location Sensing Algorithms, Elsevier, Automation in Construction (2010) vol 19, 588–595.
- [16] Myungsik Kim, Nak Young Chong, RFID based mobile robot guidance to a stationary target, Elsevier, Mechatronics 17 (2007) 217–229.
- [17] Nan Li, Burcin Becerik-Gerber, Performance based evaluation of RFID based indoor location sensing solutions for the built environment, Elsevier, Advanced Engineering Informatics 25 (2011) 535– 546.
- [18] XBee Data sheet, XBeeTM ZNet 2.5 / XBee-PROTM ZNet 2.5, OEM RF Modules by Digi International Inc.
- [19] Xinwei Wang, Shaoping Yuan, Rainer Laur, Walter Lang, Dynamic localization based on spatial reasoning with RSSI in wireless sensor networks for transport logistics, Elsevier, Sensors and Actuators, (2011) vol 171,421–428.
- [20] Xiaowei Luo , William J. O'Brien , Christine L. Julien, Comparative evaluation of Received Signal-Strength Index (RSSI) based indoor localization techniques for construction jobsites, Elsevier, Advanced Engineering Informatics (2011) 355–363.
- [21] Chih-Ning Huang, Chia-Tai Chan, ZigBee-based indoor location system by k-nearest neighbor algorithm with weighted RSSI, Elsevier, Procedia Computer Science 5 (2011) 58–65.
- [22] Andreas Fink , Helmut Beikirch, Fading Compensation for Improved Indoor RF Tracking Based on Redundant RSS Readings, SpringerLink, Autonomous and Intelligent Systems, (2011), Vol 6752, 384-395.
- [23] Alexander Wessel's, Xinwei Wang, Rainer Laur, Walter Lang, Dynamic Indoor Localization using Multilateration with RSSI in Wireless Sensor Networks for Transport Logistics, Elsevier, Procedia Engineering 5 (2010) 220–223.
- [24] Radim Zemek, Daisuke Anzai, Shinsuke Hara, Kentaro Yanagihara, Ken-ichi Kitayama, RSSI-based Localization without a Prior Knowledge of Channel Model Parameters, SpringerLink, Journal of Wireless Information Networks (2008), Vol 15, 3-4, 128-136.
- [25] R. Tesoriero, R. Tebar, J.A. Gallud, M.D. Lozano, V.M.R. Penichet, Improving location awareness in indoor spaces using RFID technology, Expert Systems with Applications 37 (2010)894-898.